

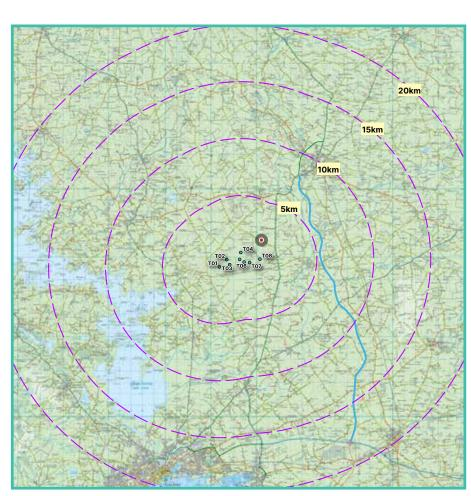
Proposed Laurclavagh
Renewable Energy Development
EIAR Volume 2
Photomontage Booklet

Culleen

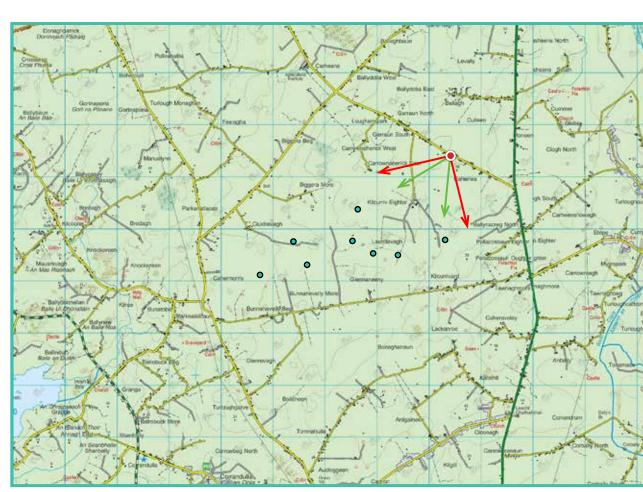
Photomontage 1

View from a local road in the Townland of Culleen. This viewpoint is located approximately 1.6km north of the nearest proposed turbine (T8).

View point grid reference	E 538,391 N 745,459
Date of image taken	21.09.2023
Time of image taken	09:38
View point elevation	50.2m
Angle of Views	90° / 53.5°
View Direction (Image Centre)	211.5°
Horizontal extent of proposed turbines	58°
Distance to nearest proposed turbine	1.6km (T8)
Number of proposed turbines visible	8/8
Turbine Hub Height	103.5m
Turbine Tip Height	185m
Turbine Rotor Diameter	163m
Montage Type	Type 4* Photomontage / Photowire / Survey / Scale Verifiable
Camera & Lens	Canon 5D Mark III / Full Frame Sensor with a 50mm Lens
Tripod	Manfrotto 190X extended to approx 1.5m.
Guidance	* Visual Representation of Development Proposals, Landscape Institute Technical Guidance Note 06/19, 2019
Map Licence	© Ordnance Survey Ireland. All rights reserved. Licence number CYAL50267517



View point relative to 20km radius.



View point relative to proposed wind farm site.

Kilcurriv Eighter

Detail of view point location.

OSI Maps: The maps within this booklet use the most up to date OSI maps available. These maps, however, do not include the recently built M17 Motorway from Galway to Tuam. For illustrative purposes the Motorway has been drawn in. The map also labels the now N83 National Road as the N17 from Galway to Tuam, adjacent to the Proposed Wind Farm Site.

Map Legend

Area shown in 90° view



Area shown in 53.5° view

View Point (

Proposed Laurclavagh Turbines 🔘

Wireline Legend

Proposed Wind Farm

Proposed Met Mast (30m)

Existing Wind Farms

Permitted Wind Farms

Other Proposed Wind Farms

Prepared by

Planning & Environmental Consultants
Tuam Road, Galway.

Tel: (091) 73 56 11 E-mail: info@mkoireland.ie

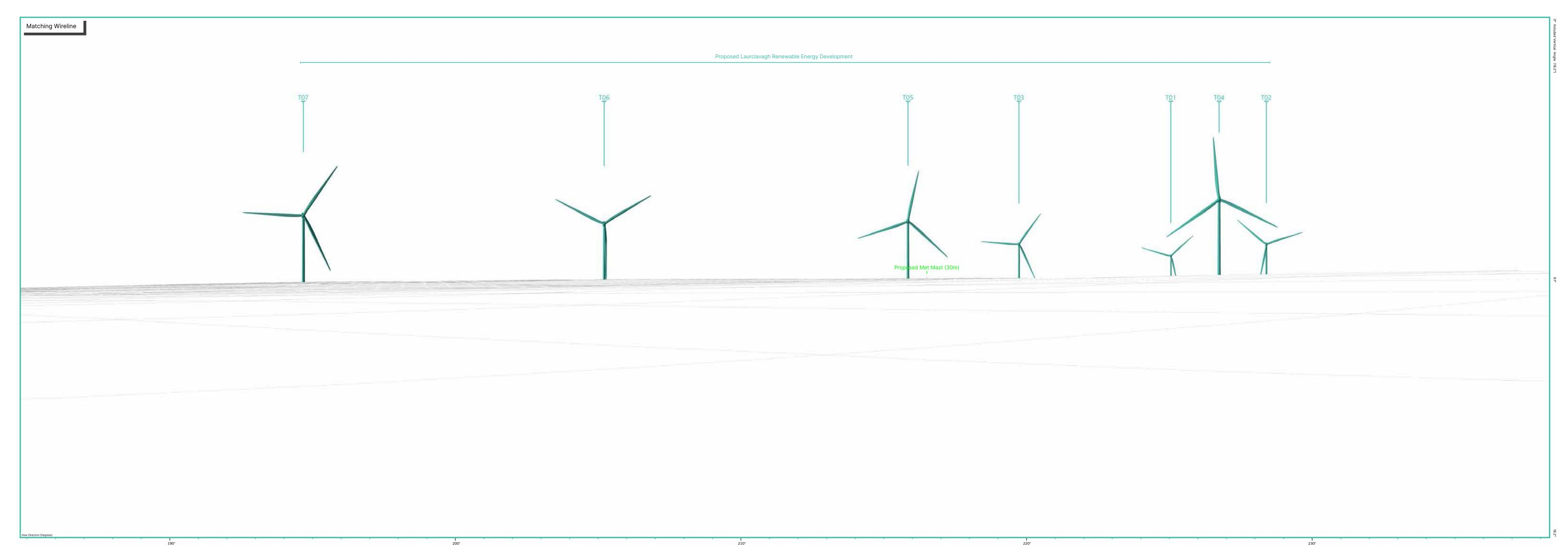


90° View Extent





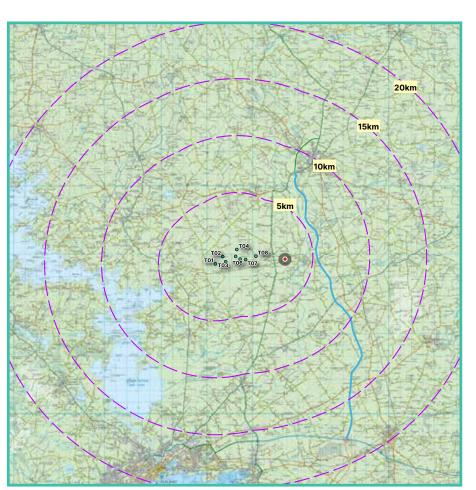
Proposed Photomontage with Cumulative at 53.5°



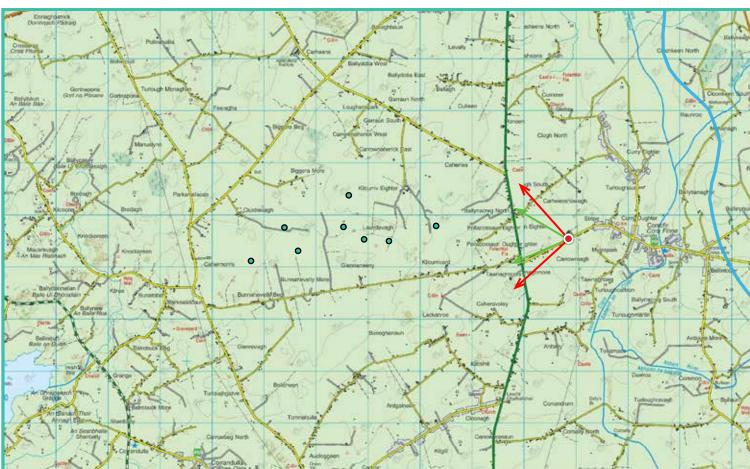
Photomontage 2

View from the L2123 Local Road in the Townland of Carrowreagh. This viewpoint is located approximately 2.6km east of the nearest proposed turbine (T8).

View point grid reference	E 540,826 N 743,560
Date of image taken	12.10.2023
Time of image taken	02:46
View point elevation	36.9m
Angle of Views	90° / 53.5°
View Direction (Image Centre)	273°
Horizontal extent of proposed turbines	15.5°
Distance to nearest proposed turbine	2.6km (T8)
Number of proposed turbines visible	8/8
Turbine Hub Height	103.5m
Turbine Tip Height	185m
Turbine Rotor Diameter	163m
Montage Type	Type 4* Photomontage / Photowire /Survey / Scale Verifiable
Camera & Lens	Canon 5D Mark III / Full Frame Sensor with a 50mm Lens
Tripod	Manfrotto 190X extended to approx 1.5m.
Guidance	* Visual Representation of Development Proposals, Landscape Institute Technical Guidance Note 06/19, 2019
Map Licence	© Ordnance Survey Ireland. All rights reserved. Licence number CYAL50267517



View point relative to 20km radius.



View point relative to proposed wind farm site.

Carriershowagh Ballynacreg North Carheenshowagh Ballynacreg North Carheenshowagh Stripe Curry Oughter Cortofin Cortofi

Detail of view point location.

The maps within this booklet use the most up to date OSI maps available. These maps, however, do not include the recently built M17 Motorway from Galway to Tuam. For illustrative purposes the Motorway has been drawn in. The map also labels the now N83 National Road as the N17 from Galway to Tuam, adjacent to the Proposed Wind Farm Site.

Map Legend

Area shown in 90° view



Area shown in 53.5° view

v

View Point

Proposed Laurclavagh Turbines



Wireline Legend

Proposed Wind Farm

Proposed Met Mast (30m)

Existing Wind Farms

Permitted Wind Farms

Other Proposed Wind Farms

Other Proposed Willa Fal

Prepared by

MKO
Planning & Environmental Consultants
Tuam Road, Galway.

Tel: (091) 73 56 11 E-mail: info@mkoireland.ie Website: www.mkoireland.ie





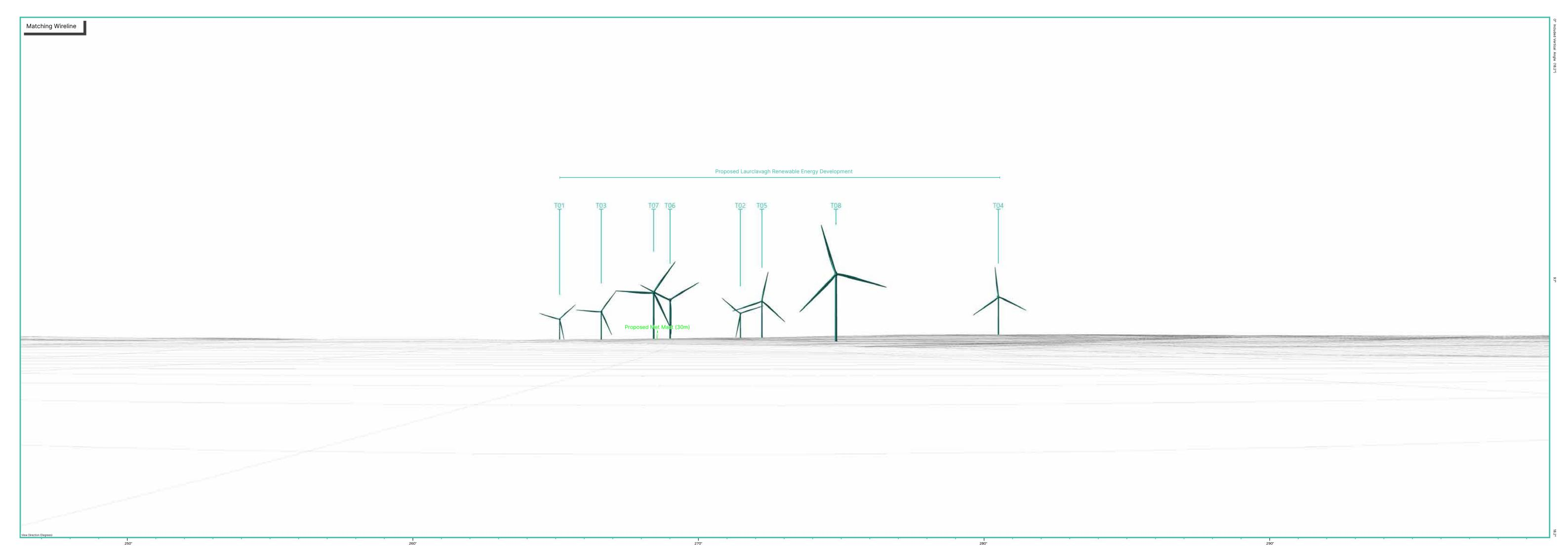


Matching Wireline



Proposed Laurational Records Bias by Conceptions

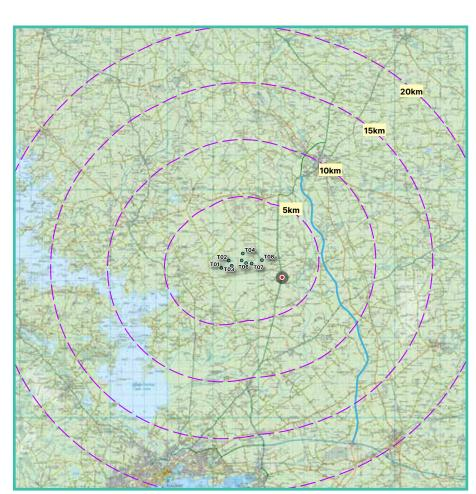
Proposed Photomontage with Cumulative at 53.5°



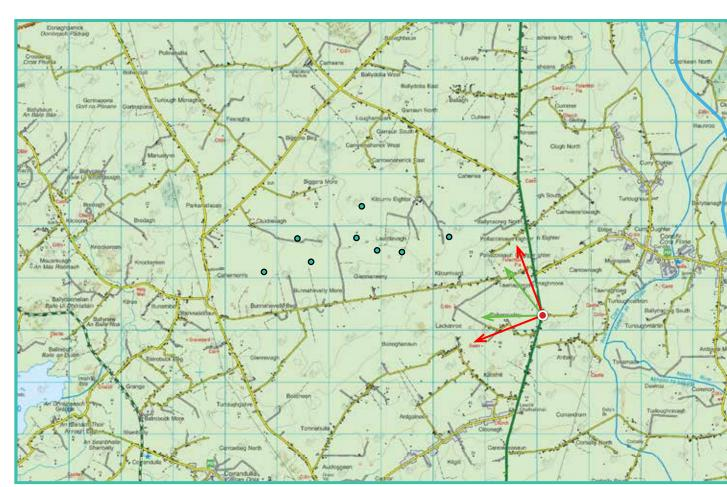
Photomontage 3

View from the N83 National Road in the Townland of Cahervoley. This viewpoint is located approximately 2.3km southeast of the nearest proposed turbine (T8).

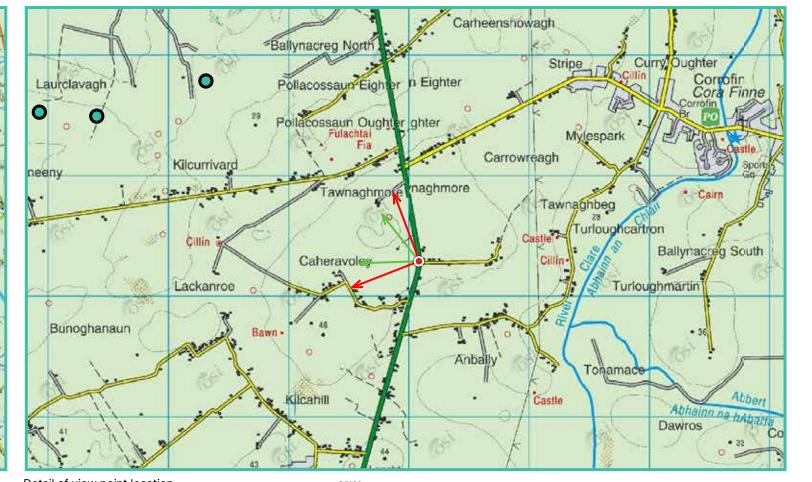
View point grid reference	E 540,061 N 742,288
Date of image taken	14.04.2023
Time of image taken	09:55
View point elevation	45.4m
Angle of Views	90° / 53.5°
View Direction (Image Centre)	294°
Horizontal extent of proposed turbines	31.5°
Distance to nearest proposed turbine	2.3km (T8)
Number of proposed turbines visible	8/8
Turbine Hub Height	103.5m
Turbine Tip Height	185m
Turbine Rotor Diameter	163m
Montage Type	Type 4* Photomontage / Photowire /Survey / Scale Verifiable
Camera & Lens	Canon 5D Mark III / Full Frame Sensor with a 50mm Lens
Tripod	Manfrotto 190X extended to approx 1.5m.
Guidance	* Visual Representation of Development Proposals, Landscape Institute Technical Guidance Note 06/19, 2019
Map Licence	© Ordnance Survey Ireland. All rights reserved. Licence number CYAL50267517



View point relative to 20km radius.



View point relative to proposed wind farm site.



Detail of view point location.

OSI Maps:
The maps within this booklet use the most up to date OSI maps available. These maps, however, do not include the recently built M17 Motorway from Galway to Tuam. For illustrative purposes the Motorway has been drawn in. The map also labels the now N83 National Road as the N17 from Galway to Tuam, adjacent to the Proposed Wind Farm Site. Map Legend

Area shown in 90° view

Area shown in 53.5° view

View Point (

Proposed Laurclavagh Turbines O

Wireline Legend

Proposed Wind Farm

Proposed Met Mast (30m)

Existing Wind Farms

Permitted Wind Farms

Other Proposed Wind Farms

Prepared by


Planning & Environmental Consultants Tuam Road, Galway.


Tel: (091) 73 56 11 E-mail: info@mkoireland.ie









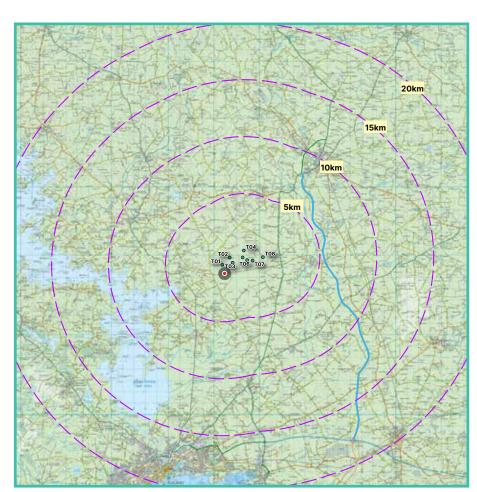


Matching Wireline Proposed Laurclavagh Renewable Energy Development

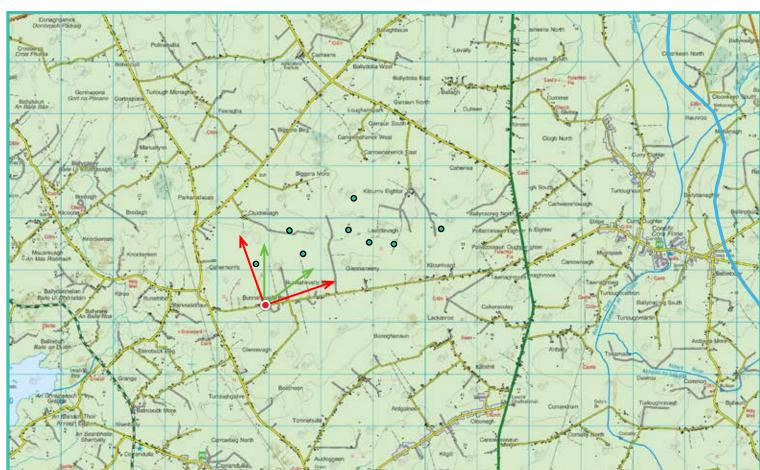
Photomontage 4

View from a local road in the Townland of Bunnahevelly Beg. This viewpoint is located approximately 818m south of the nearest proposed turbine (T1).

View point grid reference	E 534,910 N 742,345
Date of image taken	22.07.2022
Time of image taken	15:43
View point elevation	28.9m
Angle of Views	90° / 53.5°
View Direction (Image Centre)	25.5°
Horizontal extent of proposed turbines	78°
Distance to nearest proposed turbine	818m (T1)
Number of proposed turbines visible	8/8
Turbine Hub Height	103.5m
Turbine Tip Height	185m
Turbine Rotor Diameter	163m
Montage Type	Type 4* Photomontage / Photowire /Survey / Scale Verifiable
Camera & Lens	Canon 5D Mark III / Full Frame Sensor with a 50mm Lens
Tripod	Manfrotto 190X extended to approx 1.5m.
Guidance	* Visual Representation of Development Proposals, Landscape Institute Technical Guidance Note 06/19, 2019
Map Licence	© Ordnance Survey Ireland. All rights reserved. Licence number CYAL50267517



View point relative to 20km radius.



View point relative to proposed wind farm site.

Bredagh Cahermorris Glennaneeny Kilcu Bunnahevelly More Bunatober Rarknaliddaun Graveyard Grange Bolisheen Turdushoans

Detail of view point location.

OSI Maps: The maps within this booklet use the most up to date OSI maps available. These maps, however, do not include the recently built M17 Motorway from Galway to Tuam. For illustrative purposes the Motorway has been drawn in. The map also labels the now N83 National Road as the N17 from Galway to Tuam, adjacent to the Proposed Wind Farm Site.

Map Legend

Area shown in 90° view



Area shown in 53.5° view



View Point 🛑

Proposed Laurclavagh Turbines 🔘



Proposed Wind Farm

Proposed Met Mast (30m)

Existing Wind Farms

Permitted Wind Farms

Other Proposed Wind Farms

MKO>

Other Proposed Wind Farm


Prepared by

MKO Planning & Environmental Consultants Tuam Road, Galway.

Tel: (091) 73 56 11 E-mail: info@mkoireland.ie Website: www.mkoireland.ie






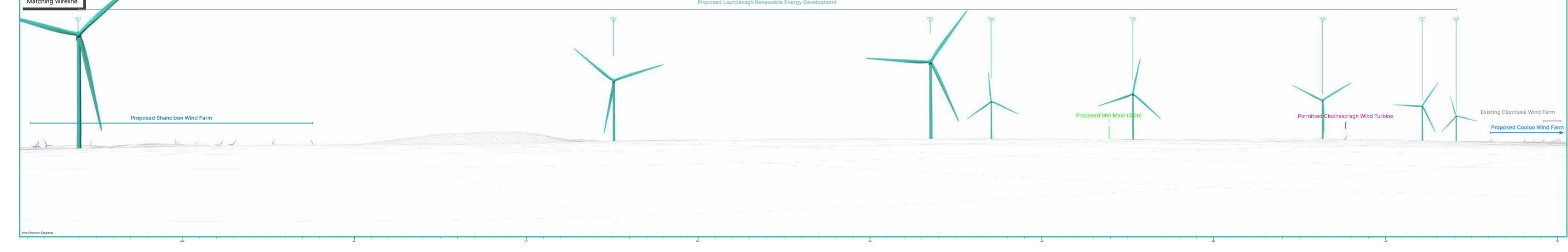






Matching Wireline

Existing Cloonlusk Wind Farm







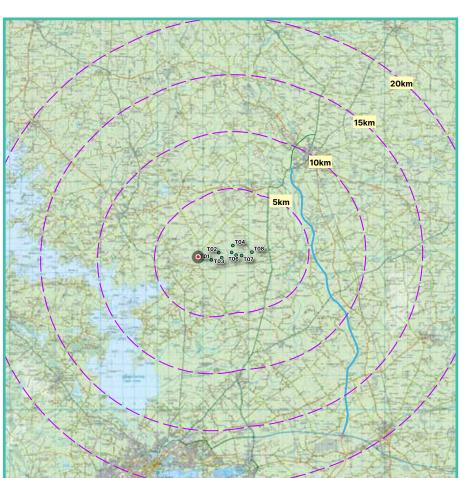


5

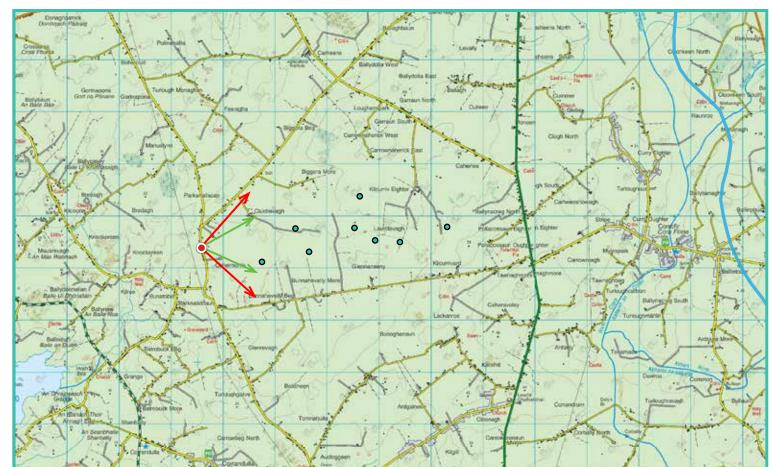
Photomontage 5

View from the L-2122 Local Road in the Townland of Cahermorris. This viewpoint is located approximately 1.2km northwest of the nearest proposed turbine (T1).

View point grid reference	E 533,554 N 743,400
Date of image taken	22.07.2022
Time of image taken	15:32
View point elevation	27.7m
Angle of Views	90° / 53.5°
View Direction (Image Centre)	87°
Horizontal extent of proposed turbines	30°
Distance to nearest proposed turbine	1.2km (T1)
Number of proposed turbines visible	8/8
Turbine Hub Height	103.5m
Turbine Tip Height	185m
Turbine Rotor Diameter	163m
Montage Type	Type 4* Photomontage / Photowire /Survey / Scale Verifiable
Camera & Lens	Canon 5D Mark III / Full Frame Sensor with a 50mm Lens
Tripod	Manfrotto 190X extended to approx 1.5m.
Guidance	* Visual Representation of Development Proposals, Landscape Institute Technical Guidance Note 06/19, 2019
Map Licence	© Ordnance Survey Ireland. All rights reserved. Licence number CYAL50267517



View point relative to 20km radius.



View point relative to proposed wind farm site.

Ballydonnellan lilo U. Dhonallain Ballydonnellan lilo U. Dhonallain

Detail of view point location.

OSI Maps: The maps within this booklet use the most up to date OSI maps available. These maps, however, do not include the recently built M17 Motorway from Galway to Tuam. For illustrative purposes the Motorway has been drawn in. The map also labels the now N83 National Road as the N17 from Galway to Tuam, adjacent to the Proposed Wind Farm Site.

Map Legend

Area shown in 90° view



Area shown in 53.5° view

View Point

Proposed Laurclavagh Turbines

Wireline Legend

Proposed Wind Farm

Proposed Met Mast (30m)

Existing Wind Farms

Permitted Wind Farms

Other Proposed Wind Farms

o and in reposed mind i din


Prepared by

MKO Planning & Environmental Consultants Tuam Road, Galway.

Tel: (091) 73 56 11 E-mail: info@mkoireland.ie



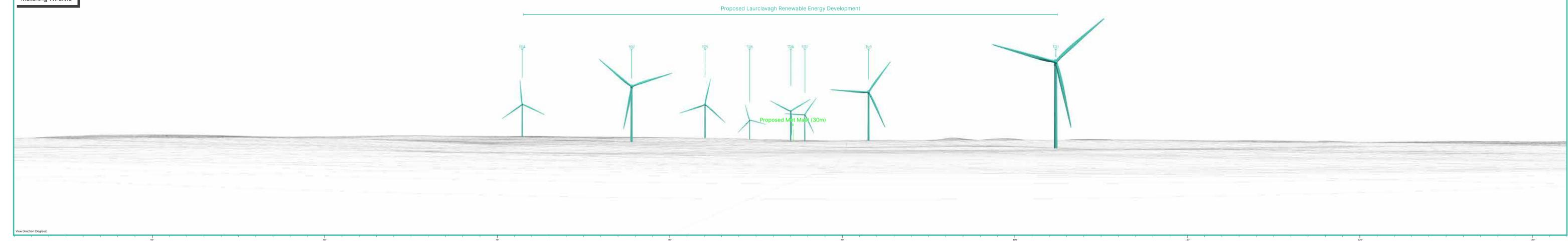
90° View Extent



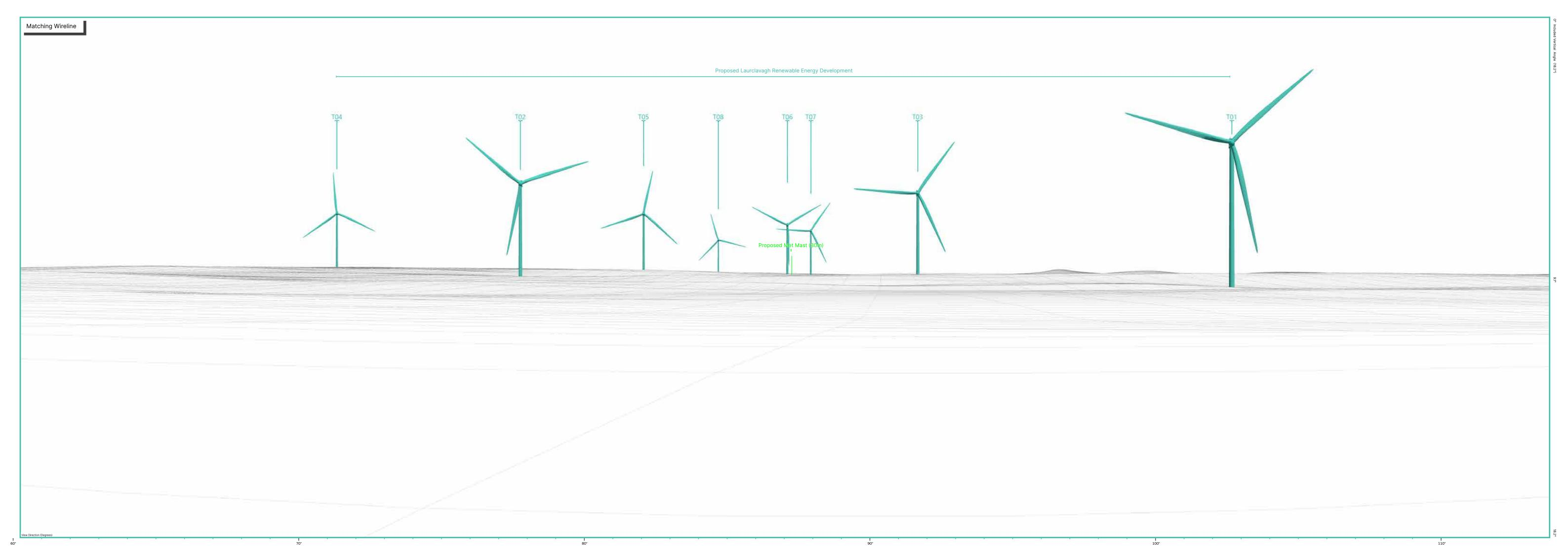


VOCETATO WHERE







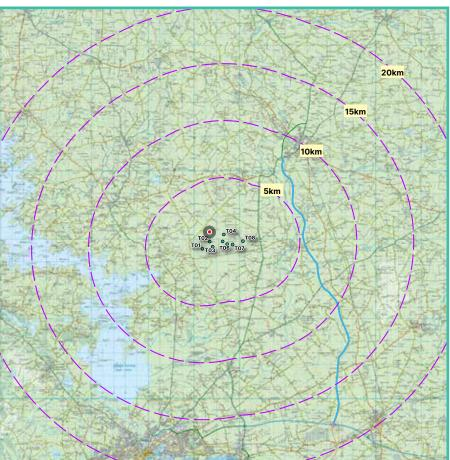


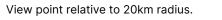
6

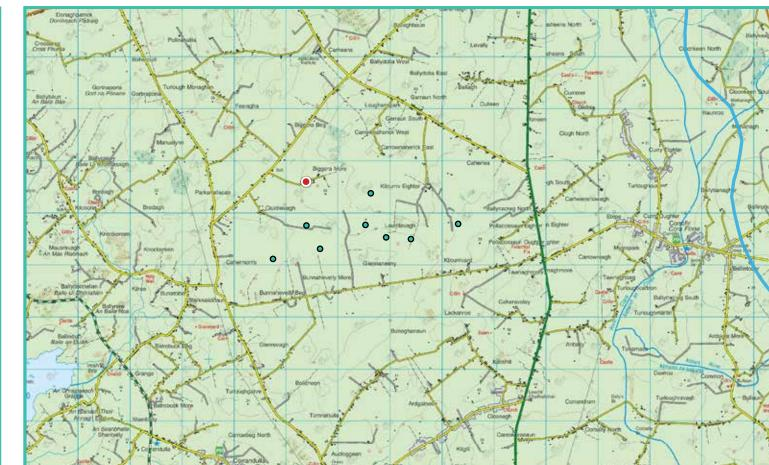
Photomontage 6

View from a local road in the townland of Biggera More. This viewpoint is located approximately 850m north of the nearest proposed turbine (T2).

	1
View point grid reference	E 535,353 N 744,628
Date of image taken	22.07.2022
Time of image taken	16:10
View point elevation	43.3m
Angle of Views	90° / 53.5°
View Direction (Image Centre)	151°
Horizontal extent of proposed turbines	61°
Distance to nearest proposed turbine	850m (T2)
Number of proposed turbines visible	5/8
Turbine Hub Height	103.5m
Turbine Tip Height	185m
Turbine Rotor Diameter	163m
Montage Type	Type 4* Photomontage / Photowire /Survey / Scale Verifiable
Camera & Lens	Canon 5D Mark III / Full Frame Sensor with a 50mm Lens
Tripod	Manfrotto 190X extended to approx 1.5m.
Guidance	* Visual Representation of Development Proposals, Landscape Institute Technical Guidance Note 06/19, 2019
Map Licence	© Ordnance Survey Ireland. All rights reserved. Licence number CYAL50267517





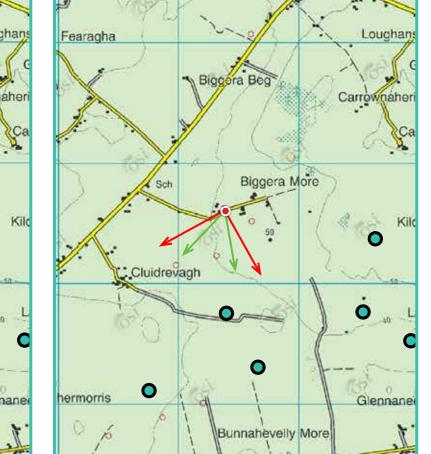


View point relative to proposed wind farm site.

OSI Maps: The maps within this booklet use the most up to date OSI maps available. These maps, however, do not include the recently built M17 Motorway from Galway to Tuam. For illustrative purposes the Motorway has been drawn in. The map also labels the now N83 National Road as the N17 from Galway to Tuam, adjacent to the Proposed Wind Farm Site.



Detail of view point location 6(A)



Detail of view point location 6(B)

Map Legend

Area shown in 90° view

Area shown in 53.5° view

View Point (

Proposed Laurclavagh Turbines 🔘

Wireline Legend

Proposed Wind Farm

Proposed Met Mast (30m)

Existing Wind Farms

Permitted Wind Farms

Other Proposed Wind Farms

Prepared by

Planning & Environmental Consultants
Tuam Road, Galway.


Tel: (091) 73 56 11 E-mail: info@mkoireland.ie Website: www.mkoireland.ie



Viewpoint 6A - 90° View Extent









Matching Wireline

Direction (Degrees)






Viewpoint 6 (A) Proposed Photomontage with Cumulative at 53.5°






Mocania Naseria

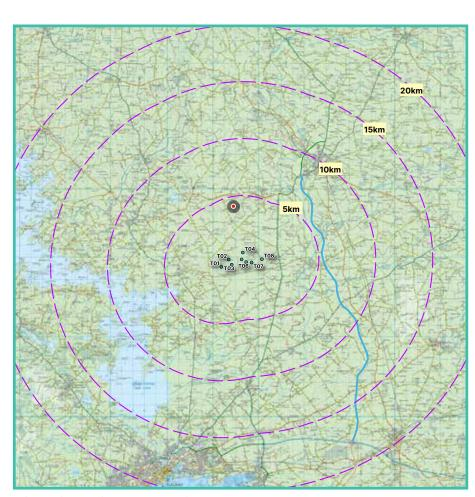


Viewpoint 6 (B) Proposed Photomontage with Cumulative at 53.5°

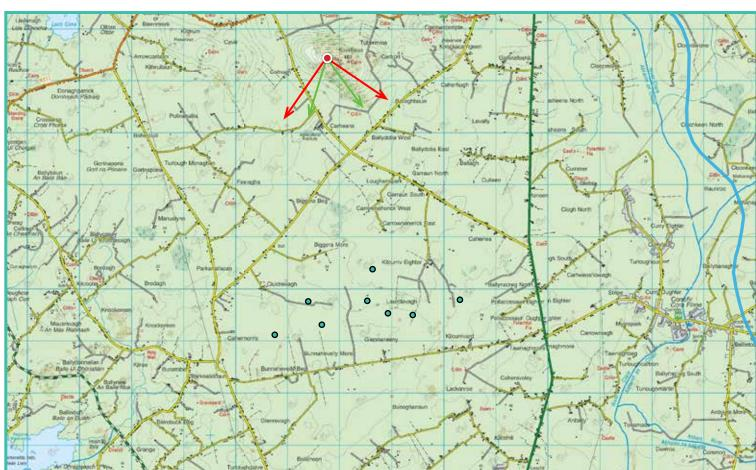


View from a local walking trail on Knockma Hill. This viewpoint is located approximately 4.1km north of the nearest proposed turbine (T4).

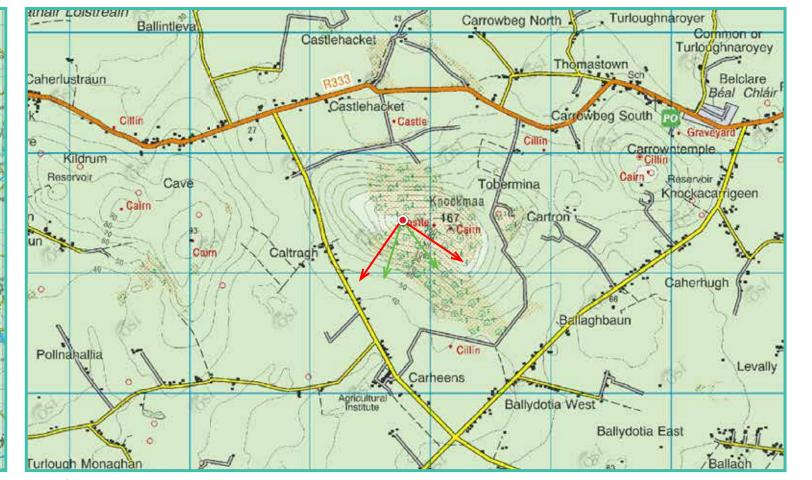
View point grid reference	E 535,726 N 748,457
Date of image taken	09.08.2022
Time of image taken	11:09
View point elevation	145.8m
Angle of Views	90° / 53.5°
View Direction (Image Centre)	170°
Horizontal extent of proposed turbines	39.5°
Distance to nearest proposed turbine	4.1km (T4)
Number of proposed turbines visible	8/8
Turbine Hub Height	103.5m
Turbine Tip Height	185m
Turbine Rotor Diameter	163m
Montage Type	Type 4* Photomontage / Photowire /Survey / Scale Verifiable
Camera & Lens	Canon 5D Mark III / Full Frame Sensor with a 50mm Lens
Tripod	Manfrotto 190X extended to approx 1.5m.
Guidance	* Visual Representation of Development Proposals, Landscape Institute Technical Guidance Note 06/19, 2019
Map Licence	© Ordnance Survey Ireland. All rights reserved. Licence number CYAL50267517



View point relative to 20km radius.



View point relative to proposed wind farm site.



Detail of view point location.

OSI Maps:
The maps within this booklet use the most up to date OSI maps available. These maps, however, do not include the recently built M17 Motorway from Galway to Tuam. For illustrative purposes the Motorway has been drawn in. The map also labels the now N83 National Road as the N17 from Galway to Tuam, adjacent to the Proposed Wind Farm Site.

Map Legend

Area shown in 90° view

Area shown in 53.5° view

View Point (

Proposed Laurclavagh Turbines 🔘

Wireline Legend

Proposed Wind Farm

Proposed Met Mast (30m)

Existing Wind Farms

Permitted Wind Farms

Other Proposed Wind Farms


Prepared by

Planning & Environmental Consultants Tuam Road, Galway.

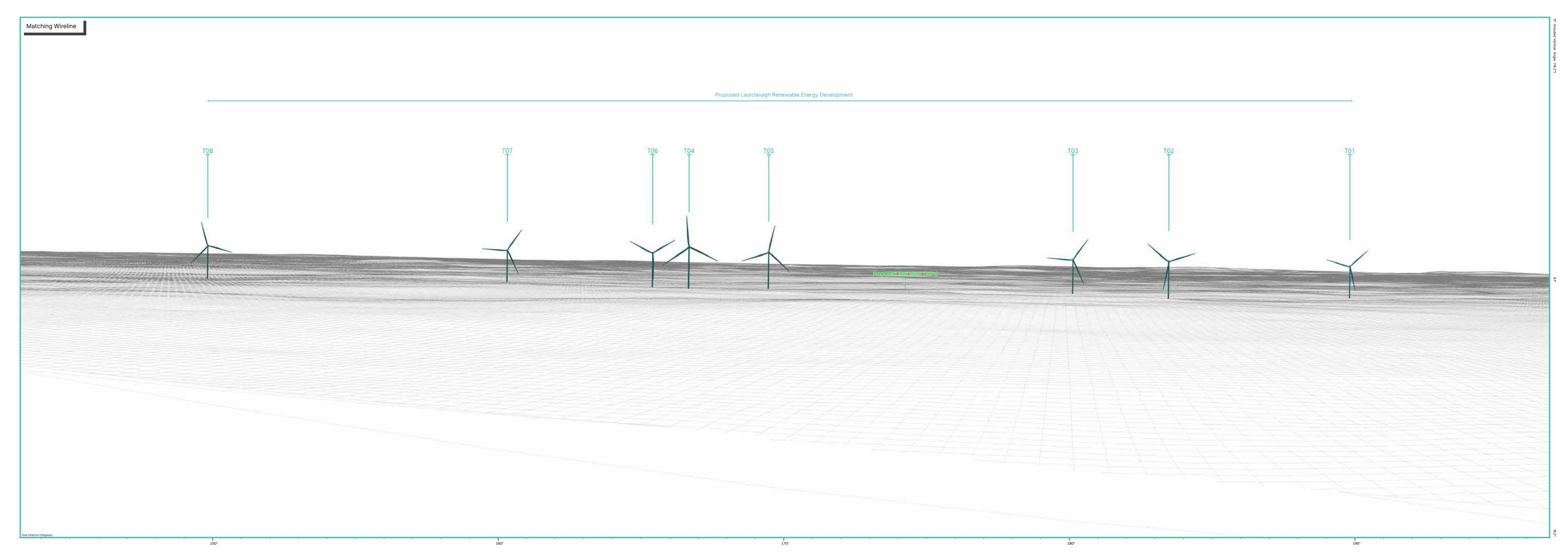
Tel: (091) 73 56 11 E-mail: info@mkoireland.ie Website: www.mkoireland.ie



90° View Extent

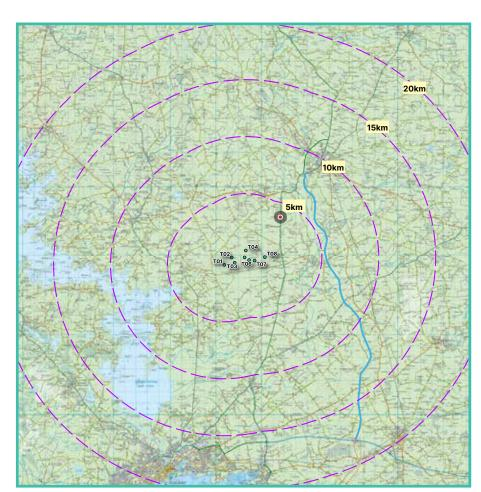


Proposed Photomontage with Cumulative at 53.5°

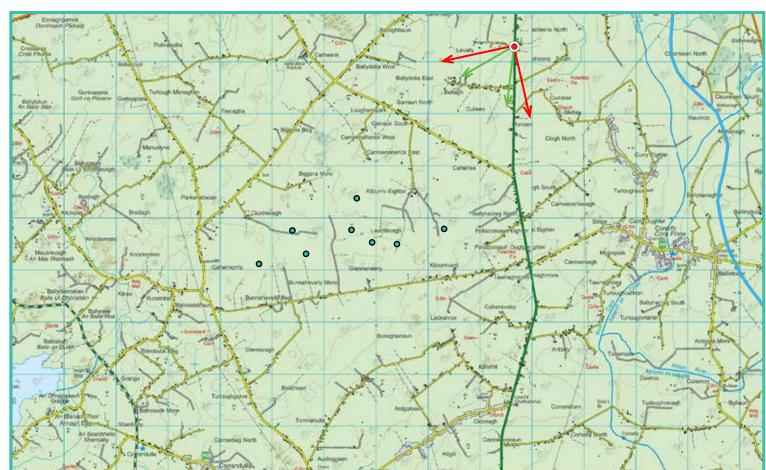


View from the N83 National Road in the Townland of Glennafosha. This viewpoint is located approximately 3.7km northeast of the nearest proposed turbine (T8).

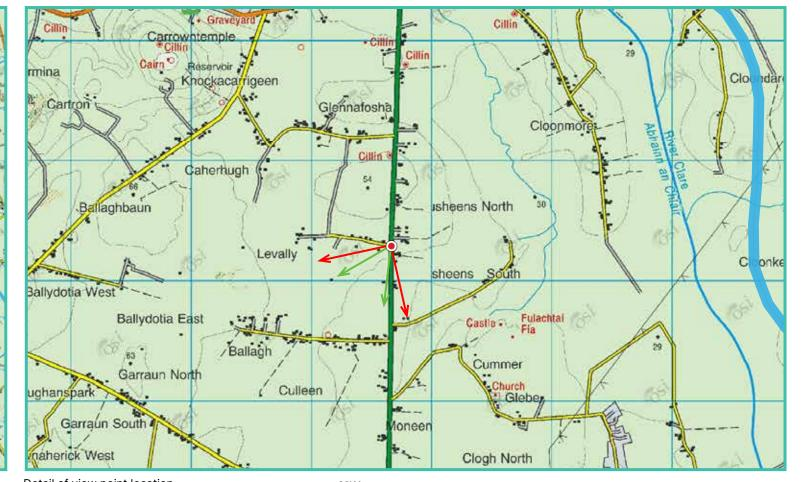
View point grid reference	E 539,633 N 747,315
Date of image taken	22.07.2022
Time of image taken	10:46
View point elevation	45.7m
Angle of Views	90° / 53.5°
View Direction (Image Centre)	213°
Horizontal extent of proposed turbines	29.5°
Distance to nearest proposed turbine	3.7km (T8)
Number of proposed turbines visible	8/8
Turbine Hub Height	103.5m
Turbine Tip Height	185m
Turbine Rotor Diameter	163m
Montage Type	Type 4* Photomontage / Photowire /Survey / Scale Verifiable
Camera & Lens	Canon 5D Mark III / Full Frame Sensor with a 50mm Lens
Tripod	Manfrotto 190X extended to approx 1.5m.
Guidance	* Visual Representation of Development Proposals, Landscape Institute Technical Guidance Note 06/19, 2019
Map Licence	© Ordnance Survey Ireland. All rights reserved. Licence number CYAL50267517



View point relative to 20km radius.



View point relative to proposed wind farm site.



Detail of view point location.

OSI Maps: The maps within this booklet use the most up to date OSI maps available. These maps, however, do not include the recently built M17 Motorway from Galway to Tuam. For illustrative purposes the Motorway has been drawn in. The map also labels the now N83 National Road as the N17 from Galway to Tuam, adjacent to the Proposed Wind Farm Site.

Map Legend

Area shown in 90° view

Area shown in 53.5° view

View Point (

Proposed Laurclavagh Turbines O

Wireline Legend

Proposed Wind Farm

Proposed Met Mast (30m)

Existing Wind Farms

Permitted Wind Farms

Other Proposed Wind Farms

Prepared by


Planning & Environmental Consultants
Tuam Road, Galway.

Tel: (091) 73 56 11 E-mail: info@mkoireland.ie Website: www.mkoireland.ie

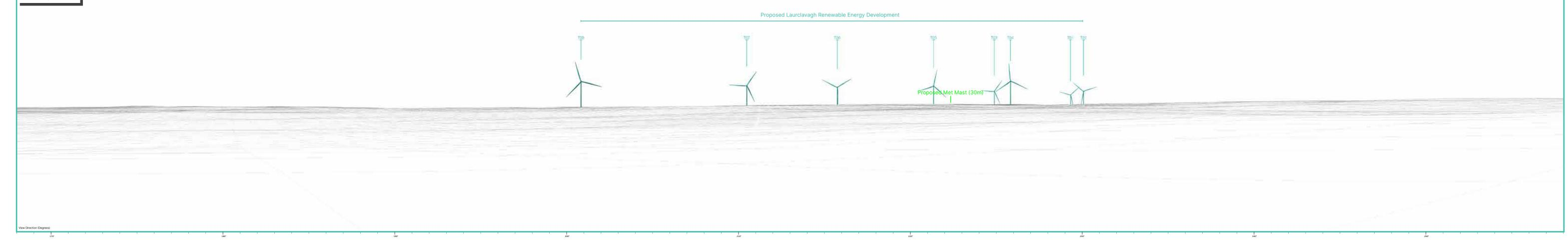















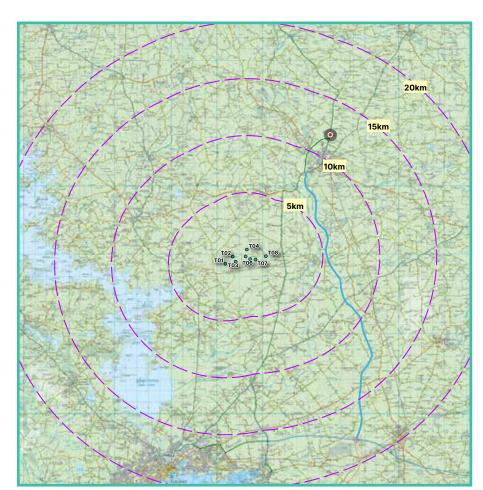


9

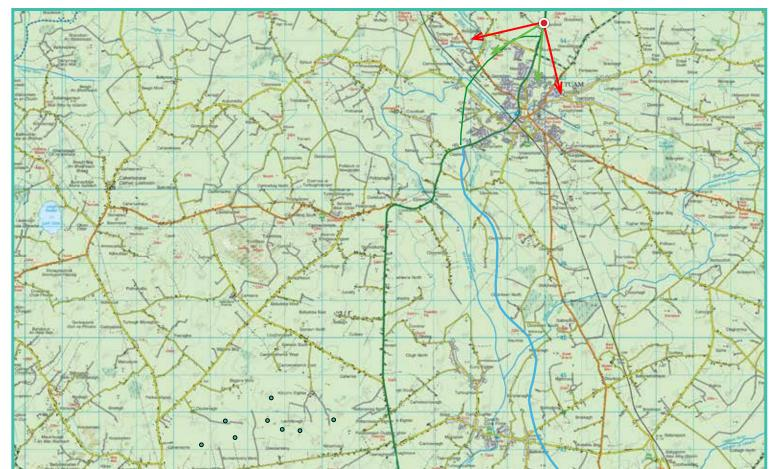
Photomontage 9

View from the N17 National Road in the Townland of Lambhill, north of Tuam Town. This viewpoint is located approximately 12km north of the nearest proposed turbine T8)

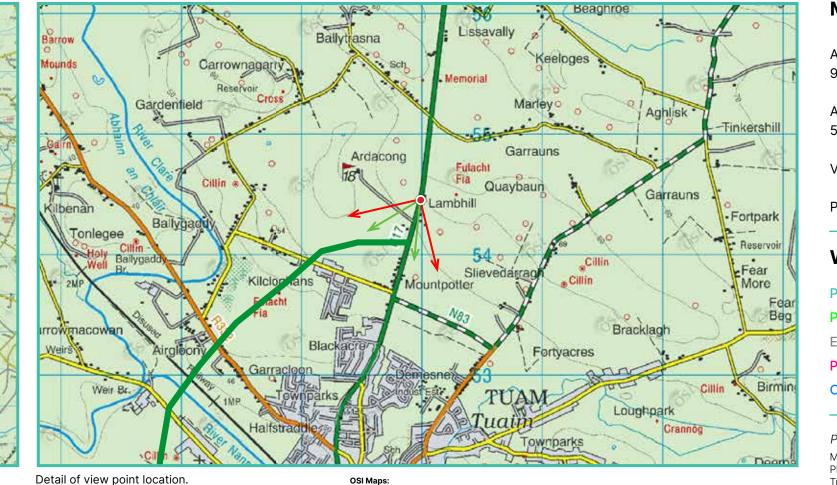
View point grid reference	E 543,954 N 754,466
Date of image taken	21.09.2023
Time of image taken	09:06
View point elevation	58.6m
Angle of Views	90° / 53.5°
View Direction (Image Centre)	212°
Horizontal extent of proposed turbines	11°
Distance to nearest proposed turbine	12km (T8)
Number of proposed turbines visible	8/8
Turbine Hub Height	103.5m
Turbine Tip Height	185m
Turbine Rotor Diameter	163m
Montage Type	Type 4* Photomontage / Photowire /Survey / Scale Verifiable
Camera & Lens	Canon 5D Mark III / Full Frame Sensor with a 50mm Lens
Tripod	Manfrotto 190X extended to approx 1.5m.
Guidance	* Visual Representation of Development Proposals, Landscape Institute Technical Guidance Note 06/19, 2019
Map Licence	© Ordnance Survey Ireland. All rights reserved. Licence number CYAL50267517



View point relative to 20km radius.



View point relative to proposed wind farm site.



OSI Maps:

The maps within this booklet use the most up to date OSI maps available. These maps, however, do not include the recently built M17 Motorway from Galway to Tuam. For illustrative purposes the Motorway has been drawn in. The map also labels the now N83 National Road as the N17 from Galway to Tuam, adjacent to the Proposed Wind Farm Site.

Map Legend

Area shown in 90° view

Area shown in 53.5° view

View Point (

Proposed Laurclavagh Turbines 🔘

Wireline Legend

Proposed Wind Farm

Proposed Met Mast (30m)

Existing Wind Farms

Permitted Wind Farms

Other Proposed Wind Farms


Prepared by


Planning & Environmental Consultants
Tuam Road, Galway.

Tel: (091) 73 56 11 E-mail: info@mkoireland.ie Website: www.mkoireland.ie













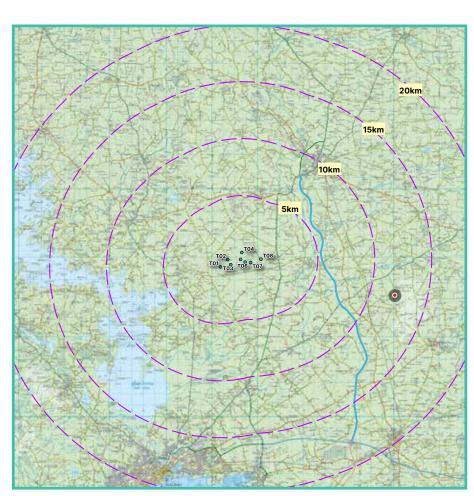


Proposed Photomontage with Cumulative at 53.5°

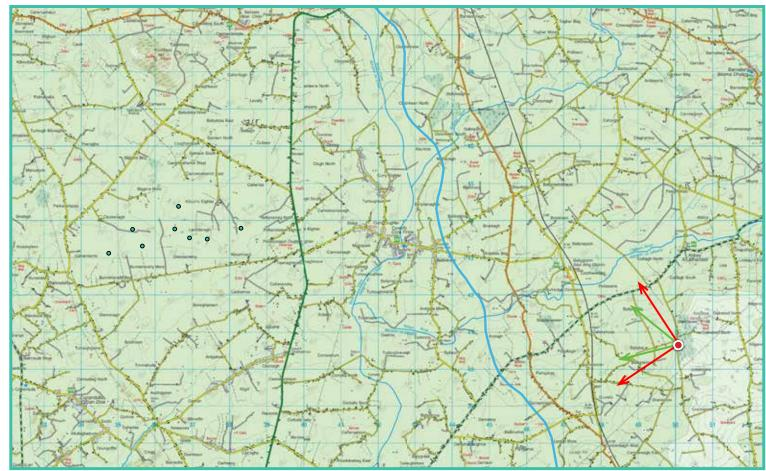


View from the L3108 Local Road in the Townland of Glennaveel. This viewpoint is located approximately 12.1km east of the nearest proposed turbine (T8).

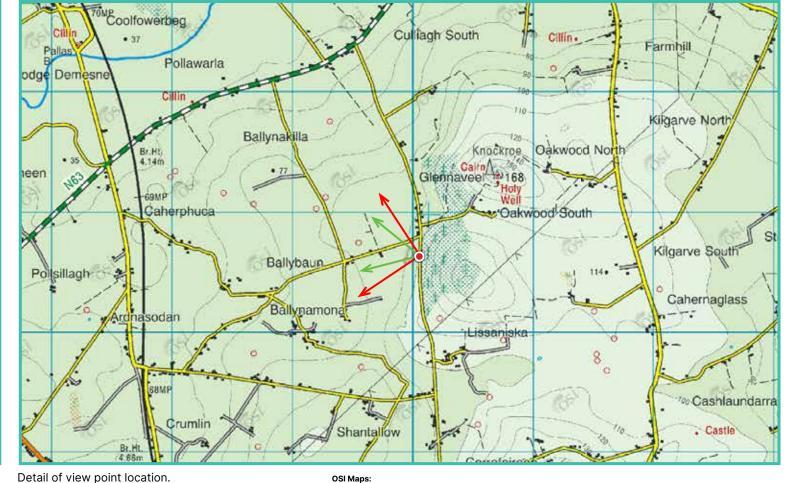
View point grid reference	E 550,024 N 740,656
Date of image taken	22.07.2022
Time of image taken	12:32
View point elevation	99.7m
Angle of Views	90° / 53.5°
View Direction (Image Centre)	282°
Horizontal extent of proposed turbines	7.5°
Distance to nearest proposed turbine	12.1km (T8)
Number of proposed turbines visible	8/8
Turbine Hub Height	103.5m
Turbine Tip Height	185m
Turbine Rotor Diameter	163m
Montage Type	Type 4* Photomontage / Photowire /Survey / Scale Verifiable
Camera & Lens	Canon 5D Mark III / Full Frame Sensor with a 50mm Lens
Tripod	Manfrotto 190X extended to approx 1.5m.
Guidance	* Visual Representation of Development Proposals, Landscape Institute Technical Guidance Note 06/19, 2019
Map Licence	© Ordnance Survey Ireland. All rights reserved. Licence number CYAL50267517



View point relative to 20km radius.



View point relative to proposed wind farm site.



Dotail of Viol

The maps within this booklet use the most up to date OSI maps available. These maps, however, do not include the recently built M17 Motorway from Galway to Tuam. For illustrative purposes the Motorway has been drawn in. The map also labels the now N83 National Road as the N17 from Galway to Tuam, adjacent to the Proposed Wind Farm Site.

Map Legend

Area shown in 90° view

in

Area shown in 53.5° view

W

View Point 🔴

Proposed Laurclavagh Turbines

Wireline Legend

Proposed Wind Farm

Proposed Met Mast (30m)

Existing Wind Farms

Permitted Wind Farms

Other Proposed Wind Farms

Other Proposed Wind Farm

Prepared by


MKO
Planning & Environmental Consultants
Tuam Road, Galway.

Tel: (091) 73 56 11 E-mail: info@mkoireland.ie Website: www.mkoireland.ie


90° View Extent










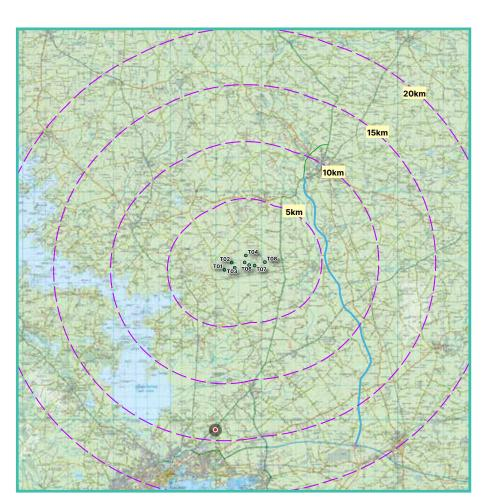


Proposed Photomontage with Cumulative at 53.5°

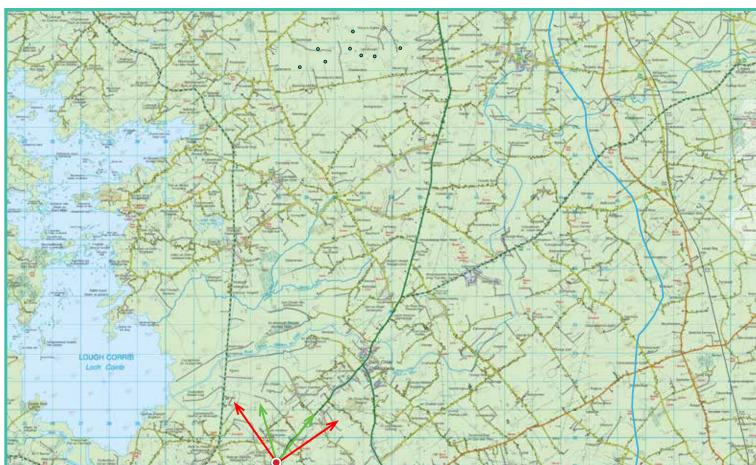


View from the L7101 Local Road in the Townland of Pollkeen, on the outskirts of Galway City. This viewpoint is located approximately 14km southeast of the nearest proposed turbine (T8).

View resist and reference	F F22 044 N 720 002
View point grid reference	E 533,911 N 729,082
Date of image taken	22.06.2023
Time of image taken	12:09
View point elevation	45.2m
Angle of Views	90° / 53.5°
View Direction (Image Centre)	10°
Horizontal extent of proposed turbines	14.5°
Distance to nearest proposed turbine	14km (T8)
Number of proposed turbines visible	8/8
Turbine Hub Height	103.5m
Turbine Tip Height	185m
Turbine Rotor Diameter	163m
Montage Type	Type 4* Photomontage / Photowire / Survey / Scale Verifiable
Camera & Lens	Canon 5D Mark III / Full Frame Sensor with a 50mm Lens
Tripod	Manfrotto 190X extended to approx 1.5m.
Guidance	* Visual Representation of Development Proposals, Landscape Institute Technical Guidance Note 06/19, 2019
Map Licence	© Ordnance Survey Ireland. All rights reserved. Licence number CYAL50267517



View point relative to 20km radius.



View point relative to proposed wind farm site.



Detail of view point location.

The maps within this booklet use the most up to date OSI maps available. These maps, however, do not include the recently built M17 Motorway from Galway to Tuam. For illustrative purposes the Motorway has been drawn in. The map also labels the now N83 National Road as the N17 from Galway to Tuam, adjacent to the Proposed Wind Farm Site.

Map Legend

Area shown in

W

Area shown in 53.5° view

View Point

Proposed Laurclavagh Turbines

Wireline Legend

Proposed Wind Farm

Proposed Met Mast (30m)

Existing Wind Farms

Permitted Wind Farms

Other Proposed Wind Farms

Prepared by

MKO
Planning & Environmental Consultants
Tuam Road, Galway.


Tel: (091) 73 56 11 E-mail: info@mkoireland.ie Website: www.mkoireland.ie





90° View Extent



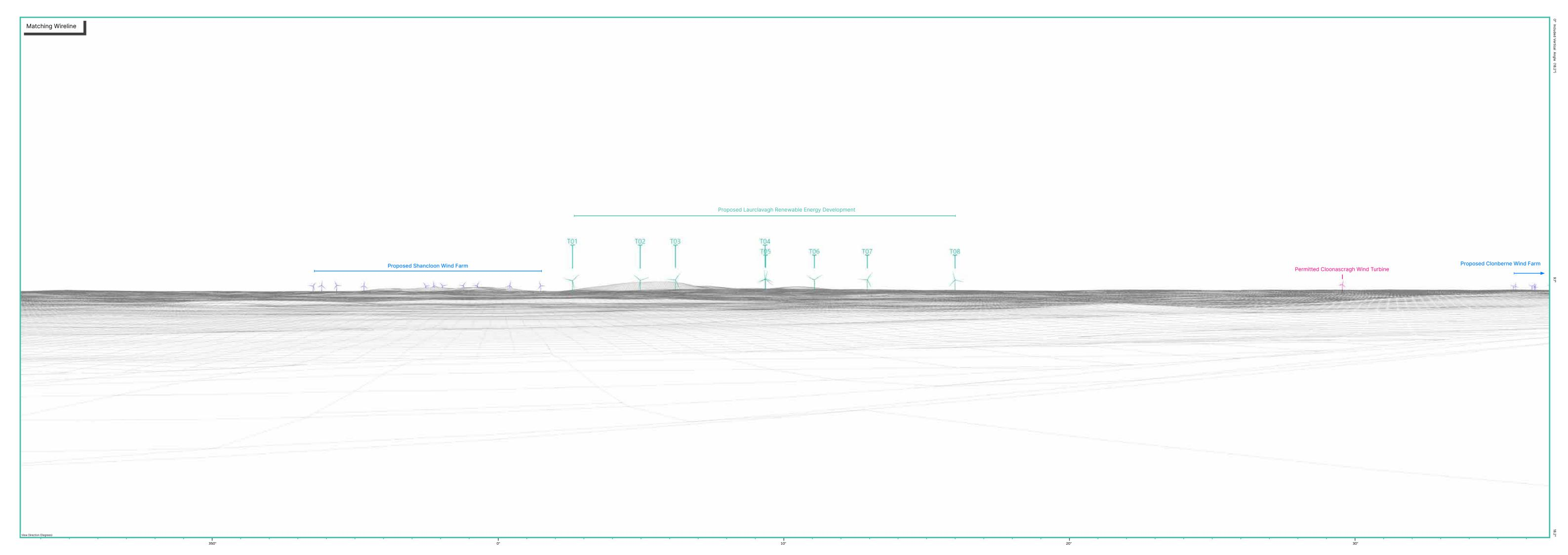






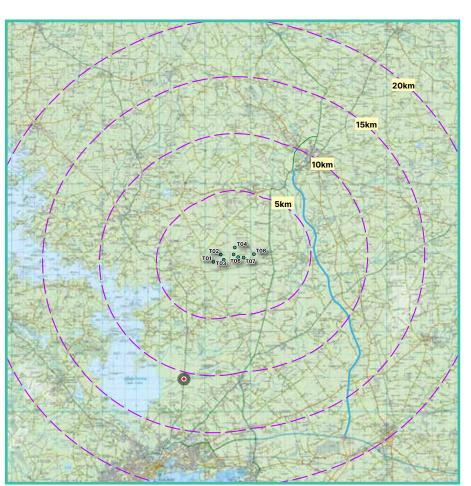






View along the N84 National Road on the Curramore Bridge over the River Clare in the Townland of Sylaun. This viewpoint is located approximately 10.6km southwest of the nearest proposed turbine (T1).

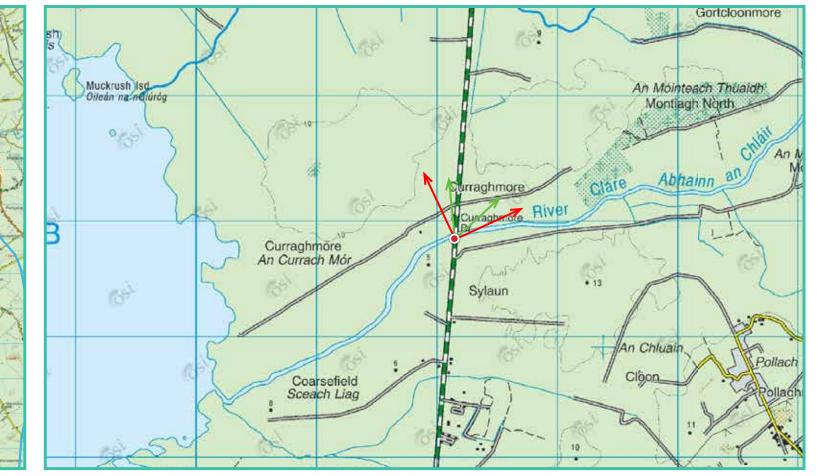
turbine (11).	
View point grid reference	E 532,124 N 732,856
Date of image taken	22.06.2023
Time of image taken	12:36
View point elevation	7.7m
Angle of Views	90° / 53.5°
View Direction (Image Centre)	21°
Horizontal extent of proposed turbines	15°
Distance to nearest proposed turbine	10.6km (T1)
Number of proposed turbines visible	8/8
Turbine Hub Height	103.5m
Turbine Tip Height	185m
Turbine Rotor Diameter	163m
Montage Type	Type 4* Photomontage / Photowire /Survey / Scale Verifiable
Camera & Lens	Canon 5D Mark III / Full Frame Sensor with a 50mm Lens
Tripod	Manfrotto 190X extended to approx 1.5m.
Guidance	* Visual Representation of Development Proposals, Landscape Institute Technical Guidance Note 06/19, 2019
Map Licence	© Ordnance Survey Ireland. All rights reserved. Licence number CYAL50267517



View point relative to 20km radius.



View point relative to proposed wind farm site.



Detail of view point location.

OSI Maps: The maps within this booklet use the most up to date OSI maps available. These maps, however, do not include the recently built M17 Motorway from Galway to Tuam. For illustrative purposes the Motorway has been drawn in. The map also labels the now N83 National Road as the N17 from Galway to Tuam, adjacent to the Proposed Wind Farm Site.

Map Legend

Area shown in 90° view



Area shown in 53.5° view

View Point

Proposed Laurclavagh Turbines

Wireline Legend

Proposed Wind Farm

Proposed Met Mast (30m)

Existing Wind Farms

Permitted Wind Farms

Other Proposed Wind Farms


Prepared by

MKO Planning & Environmental Consultants Tuam Road, Galway.


Tel: (091) 73 56 11 E-mail: info@mkoireland.ie Website: www.mkoireland.ie






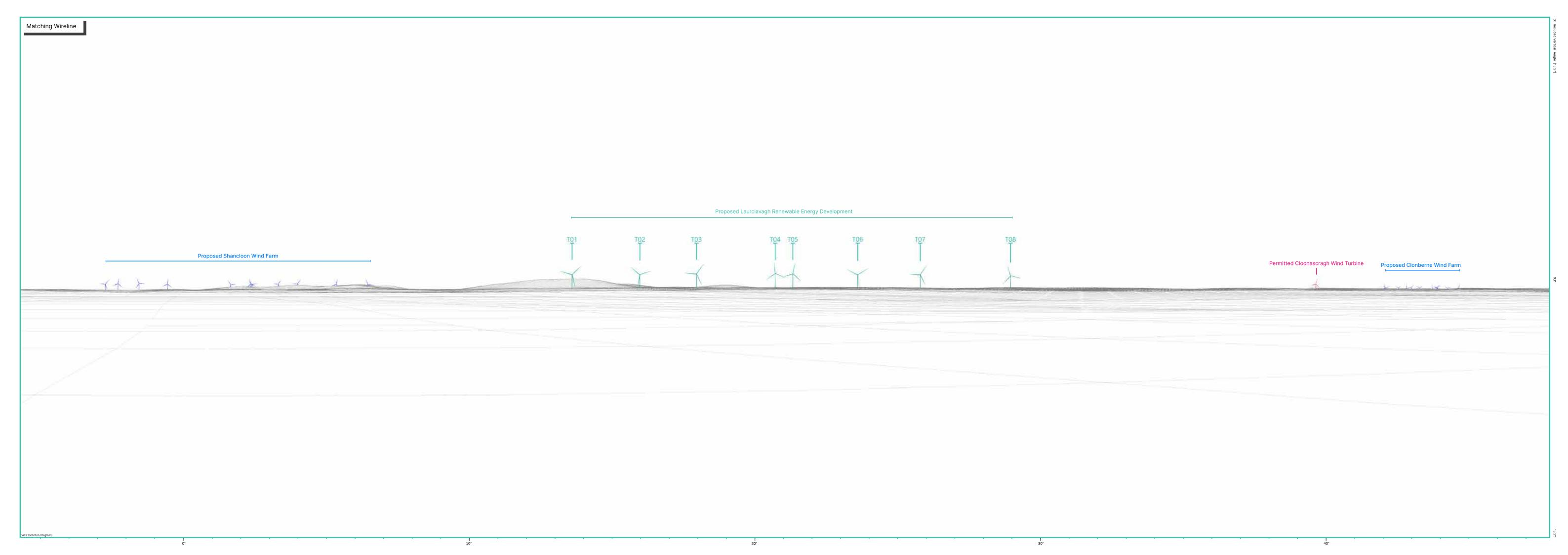


Eddt (Donat NA Fem



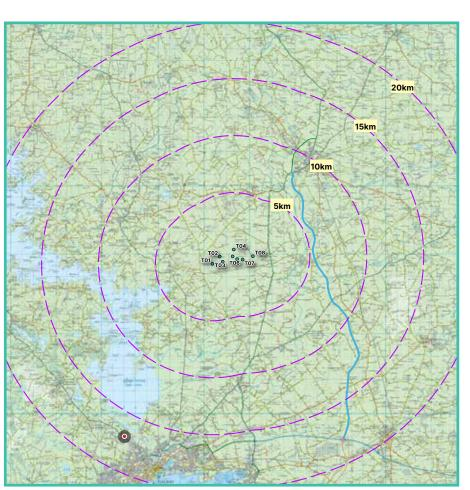




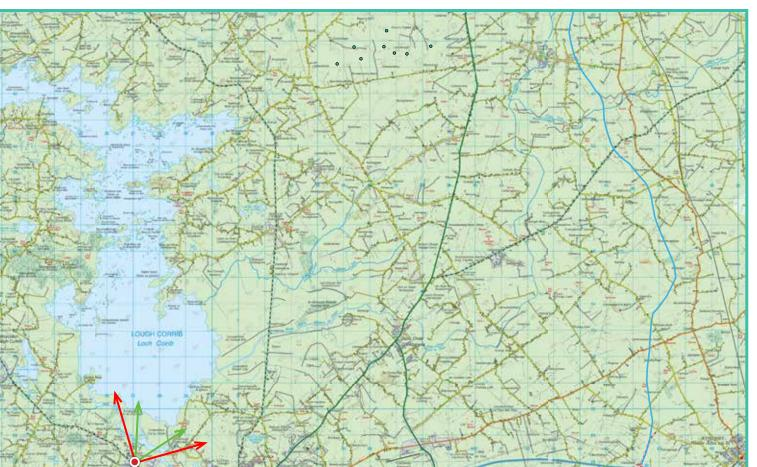


View from the N59 National Road at Glenlo Abbey in the Townland of Kentfield on the outskirts of Galway City. This viewpoint is located approximately 17.1km southwest of the nearest proposed turbine (T1).

· · ·	
View point grid reference	E 526,956 N 727,994
Date of image taken	22.06.2023
Time of image taken	14:31
View point elevation	34.3m
Angle of Views	90° / 53.5°
View Direction (Image Centre)	30°
Horizontal extent of proposed turbines	8°
Distance to nearest proposed turbine	17.1km (T1)
Number of proposed turbines visible	8/8
Turbine Hub Height	103.5m
Turbine Tip Height	185m
Turbine Rotor Diameter	163m
Montage Type	Type 4* Photomontage / Photowire /Survey / Scale Verifiable
Camera & Lens	Canon 5D Mark III / Full Frame Sensor with a 50mm Lens
Tripod	Manfrotto 190X extended to approx 1.5m.
Guidance	* Visual Representation of Development Proposals, Landscape Institute Technical Guidance Note 06/19, 2019
Map Licence	© Ordnance Survey Ireland. All rights reserved. Licence number CYAL50267517



View point relative to 20km radius.



View point relative to proposed wind farm site.

Pollagh Ait Ti Seonac Baile as ighrunaigh Boley as Chaosthairin Coolanillaun Coolanillaun Coil an Oilean Menlough Mionlach Mi

Detail of view point location.

OSI Maps:

The maps within this booklet use the most up to date OSI maps available. These maps, however, do not include the recently built M17 Motorway from Galway to Tuam. For illustrative purposes the Motorway has been drawn in. The map also labels the now N83 National Road as the N17 from Galway to Tuam, adjacent to the Proposed Wind Farm Site.

Map Legend

Area shown in

iew

Area shown in 53.5° view

View Point

Proposed Laurclavagh Turbines

Wireline Legend

Proposed Wind Farm

Proposed Met Mast (30m)

Existing Wind Farms

Permitted Wind Farms

Other Proposed Wind Farms

other rioposed wind rain

Prepared by


MKO
Planning & Environmental Consultants
Tuam Road, Galway.


Tel: (091) 73 56 11 E-mail: info@mkoireland.ie Website: www.mkoireland.ie







90° View Extent

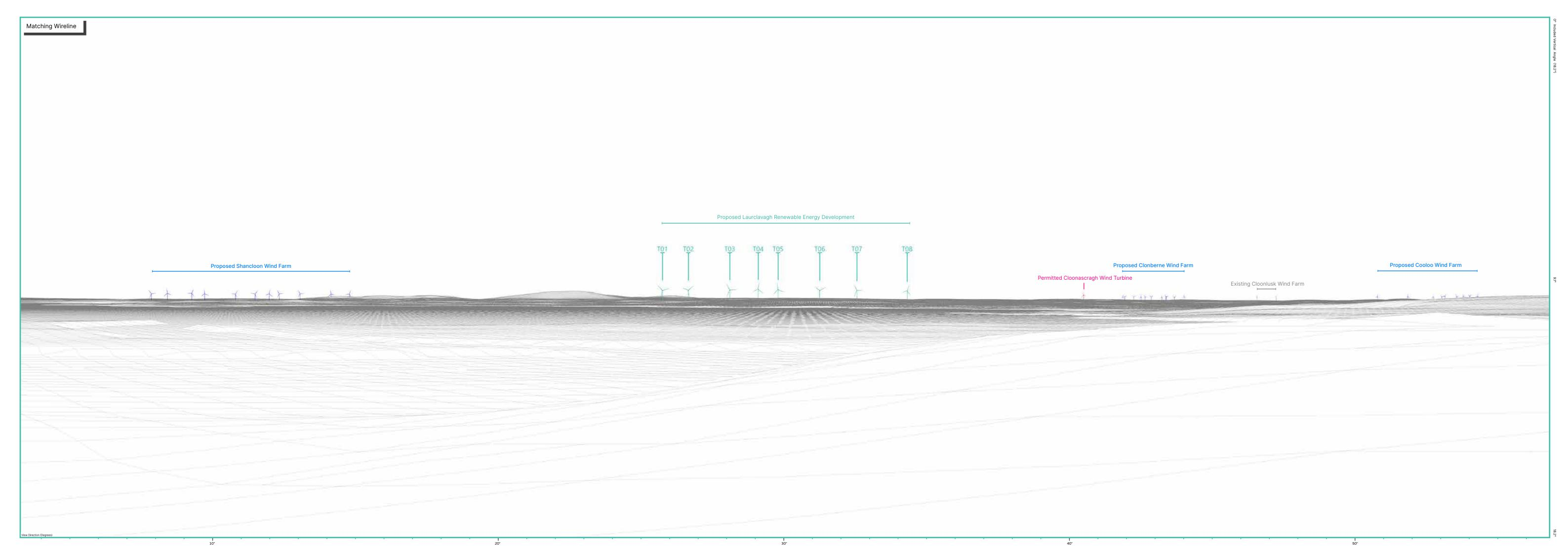






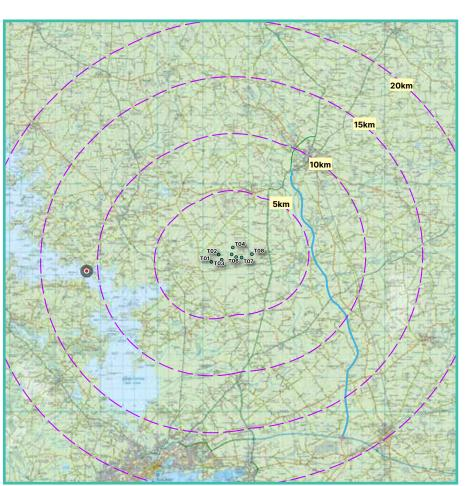




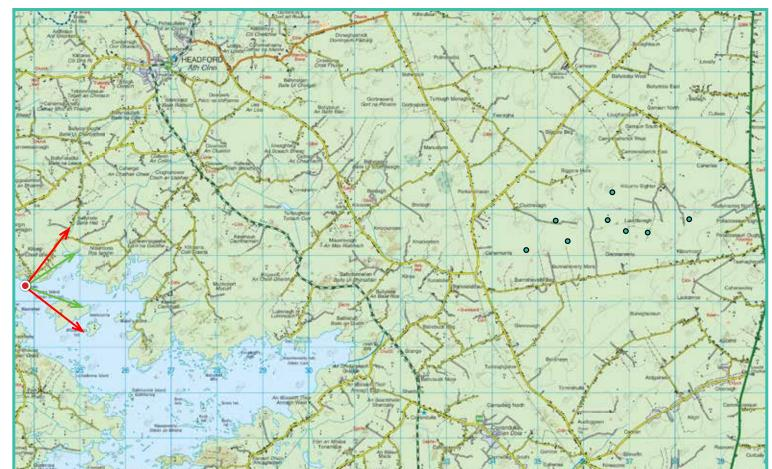


View from Co. Galway Designated Protected View 31 at Kilbeg Pier on Lough Corrib in the Townland of Kilbeg. This viewpoint is located approximately 10.9km west of the nearest proposed turbine (T1).

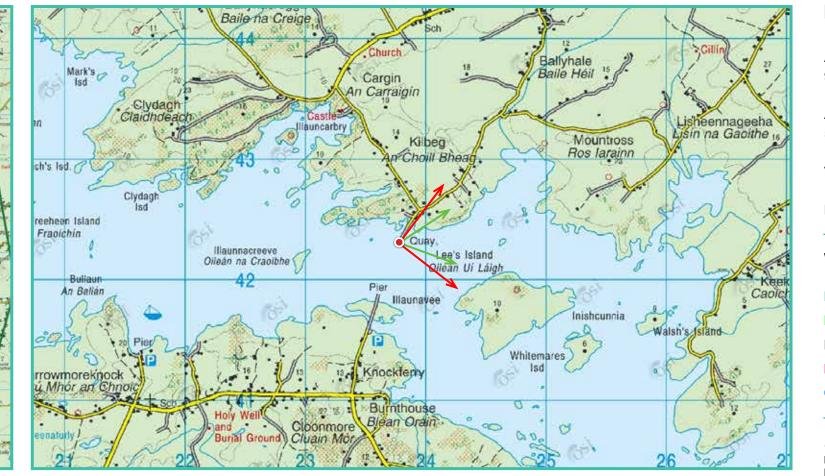
proposed turbine (11).	
View point grid reference	E 523,770 N 742,345
Date of image taken	22.06.2023
Time of image taken	13:30
View point elevation	3.5m
Angle of Views	90° / 53.5°
View Direction (Image Centre)	83°
Horizontal extent of proposed turbines	5°
Distance to nearest proposed turbine	10.9km (T1)
Number of proposed turbines visible	8/8
Turbine Hub Height	103.5m
Turbine Tip Height	185m
Turbine Rotor Diameter	163m
Montage Type	Type 4* Photomontage / Photowire /Survey / Scale Verifiable
Camera & Lens	Canon 5D Mark III / Full Frame Sensor with a 50mm Lens
Tripod	Manfrotto 190X extended to approx 1.5m.
Guidance	* Visual Representation of Development Proposals, Landscape Institute Technical Guidance Note 06/19, 2019
Map Licence	© Ordnance Survey Ireland. All rights reserved. Licence number CYAL50267517



View point relative to 20km radius.



View point relative to proposed wind farm site.



Detail of view point location.

OSI Maps: The maps within this booklet use the most up to date OSI maps available. These maps, however, do not include the recently built M17 Motorway from Galway to Tuam. For illustrative purposes the Motorway has been drawn in. The map also labels the now N83 National Road as the N17 from Galway to Tuam, adjacent to the Proposed Wind Farm Site.

Map Legend

Area shown in 90° view

Area shown in 53.5° view

View Point

Proposed Laurclavagh Turbines

Wireline Legend

Proposed Wind Farm

Proposed Met Mast (30m)

Existing Wind Farms

Permitted Wind Farms

Other Proposed Wind Farms

Other Proposed Wind Farm


Prepared by


MKO Planning & Environmental Consultants Tuam Road, Galway.

Tel: (091) 73 56 11 E-mail: info@mkoireland.ie Website: www.mkoireland.ie









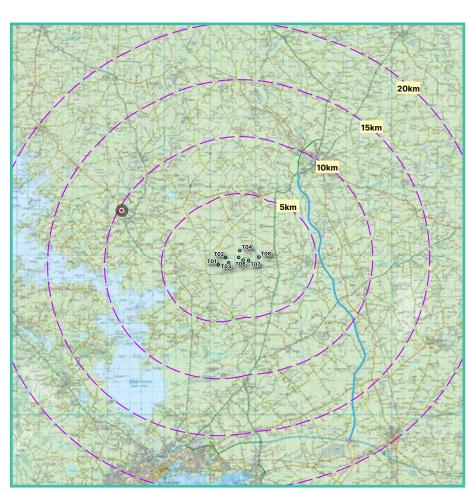




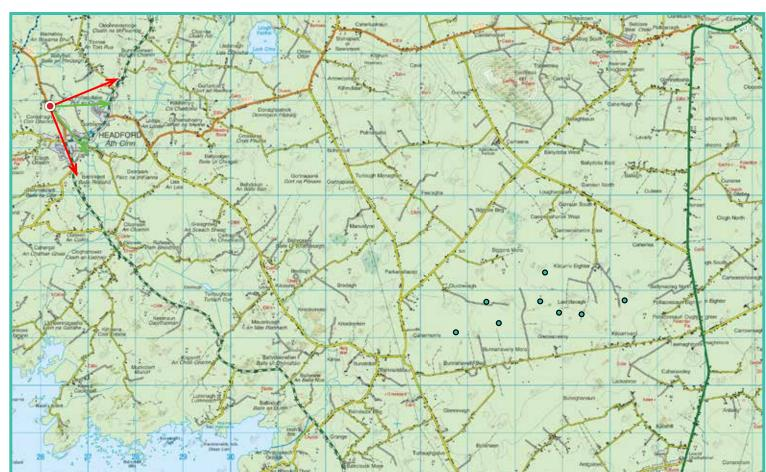
Matching Wireline Proposed Laurclavagh Renewable Energy Development

View from the R334 Regional Road in the Townland of Cordarragh, northwest of Headford. This viewpoint is located approximately 9.8km northwest of the nearest proposed turbine (T1).

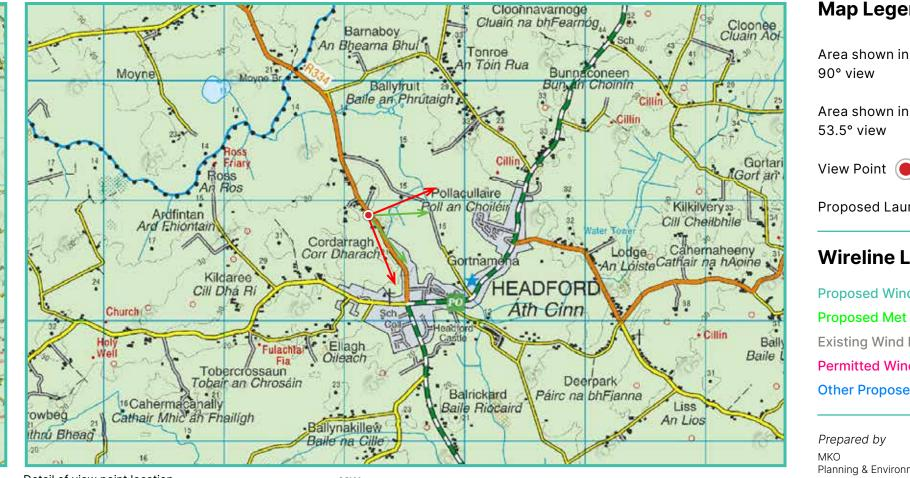
View point grid reference	E 526,181 N 747,906
Date of image taken	21.09.2023
Time of image taken	18:47
View point elevation	18m
Angle of Views	90° / 53.5°
View Direction (Image Centre)	114°
Horizontal extent of proposed turbines	10.5°
Distance to nearest proposed turbine	9.8km (T1)
Number of proposed turbines visible	8/8
Turbine Hub Height	103.5m
Turbine Tip Height	185m
Turbine Rotor Diameter	163m
Montage Type	Type 4* Photomontage / Photowire /Survey / Scale Verifiable
Camera & Lens	Canon 5D Mark III / Full Frame Sensor with a 50mm Lens
Tripod	Manfrotto 190X extended to approx 1.5m.
Guidance	* Visual Representation of Development Proposals, Landscape Institute Technical Guidance Note 06/19, 2019
Map Licence	© Ordnance Survey Ireland. All rights reserved. Licence number CYAL50267517



View point relative to 20km radius.



View point relative to proposed wind farm site.



Detail of view point location.

OSI Maps:
The maps within this booklet use the most up to date OSI maps available. These maps, however, do not include the recently built M17 Motorway from Galway to Tuam. For illustrative purposes the Motorway has been drawn in. The map also labels the now N83 National Road as the N17 from Galway to Tuam, adjacent to the Proposed Wind Farm Site. Map Legend

Area shown in 90° view

Area shown in 53.5° view

Proposed Laurclavagh Turbines O

Wireline Legend

Proposed Wind Farm

Proposed Met Mast (30m)

Existing Wind Farms

Permitted Wind Farms

Other Proposed Wind Farms


Prepared by

Planning & Environmental Consultants Tuam Road, Galway.

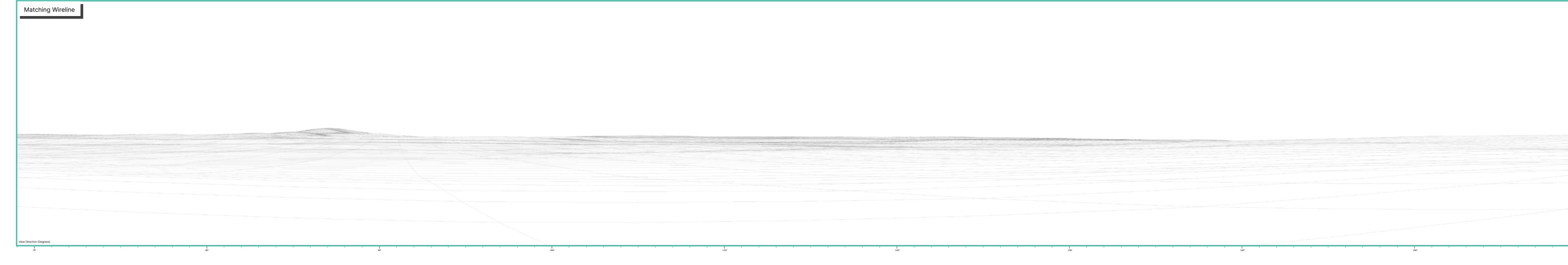
Tel: (091) 73 56 11 E-mail: info@mkoireland.ie





90° View Extent











Proposed Photomontage with Cumulative at 53.5°

